





Burlington County Multi-Jurisdictional Hazard Mitigation Plan 2024 Update

Steering Committee Draft Plan Review Meeting

February 15, 2024

While waiting for the meeting to start, please enter your name and department/agency in the chat.



Today's Agenda

- 1. Welcome and Introductions
- 2. Project Status
- 3. Plan Maintenance Procedures
- 4. HMP Draft Review
- 5. Feedback and Input
- 6. Next Steps
- 7. Questions/Wrap Up





Project Status

Schedule





Planning Process

Risk Assessment

Public Involvement **Strategy**

Mitigation Strategy

Plan Maintenance **Plan Update** and **Deliverables**

Plan Adoption

Project Management and Coordination

Kick-Off Meetings - August 2023

Identify Actions –

- September-November 2023
- Draft by February 2024 Draft to NJOEM by April 2024
 - Draft to FEMA by May 2024

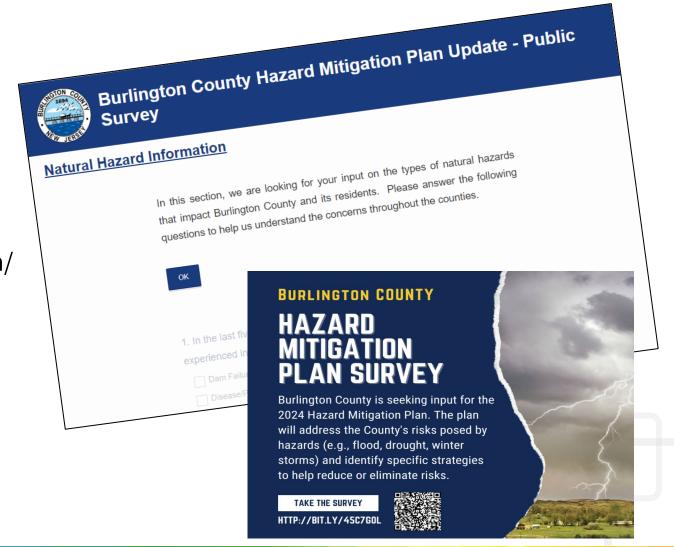
- Goals and finalize hazards August 2023
- Risk Assessment October 2023

Finalize by end of February 2024

Public Outreach and Engagement



- Public Outreach Toolkit
 - Social media templates and posts
 - Printable materials
- Surveys
 - Input on draft plan
- HMP website https://www.burlingtoncountynjhmp.com/
- Make efforts to reach out to:
 - General Public
 - Stakeholders
 - Neighbors
 - Socially Vulnerable Populations





Annex Progress



Jurisdiction	Status			
Bass River (Twp)	Incomplete			
Beverly (C)	Incomplete			
Bordentown (C)	Incomplete			
Bordentown (Twp)	Complete			
Burlington (C)	Complete			
Burlington (Twp)	Incomplete			
Chesterfield (Twp)	Complete			
Cinnaminson (Twp)	Complete			
Delanco (Twp)	Incomplete			
Delran (Twp)	Incomplete			

Jurisdiction	Status			
Eastampton (Twp)	Incomplete			
Edgewater Park (Twp)	Incomplete			
Evesham (Twp)	Incomplete			
Fieldsboro (B)	Incomplete			
Florence (Twp)	Incomplete			
Hainesport (Twp)	Incomplete			
Lumberton (Twp)	Incomplete			
Mansfield (Twp)	Incomplete			
Maple Shade (Twp)	Complete			
Medford (Twp)	Complete			

An

Annex Progress



Jurisdiction	Status			
Medford Lakes (B)	Incomplete			
Moorestown (Twp)	Complete			
Mt. Holly (Twp)	Incomplete			
Mt. Laurel (Twp)	Incomplete			
New Hanover (Twp)	Incomplete			
North Hanover (Twp)	Incomplete			
Palmyra (B)	Incomplete			
Pemberton (B)	Incomplete			
Pemberton (Twp)	Complete			
Riverside (Twp)	Complete			

Jurisdiction	Status			
Riverton (B)	Incomplete			
Shamong (Twp)	Incomplete			
Southampton (Twp)	Incomplete			
Springfield (Twp)	Incomplete			
Tabernacle (Twp)	Incomplete			
Washington (Twp)	Complete			
Westampton (Twp)	Incomplete			
Willingboro (Twp)	Incomplete			
Woodland (Twp)	Incomplete			
Wrightstown (B)	Incomplete			



HMP Draft Review



- New FEMA requirements
 - Participation engaged and actively participating throughout the process
 - Stakeholder involvement
 - Community lifelines
 - Socially vulnerable populations
 - Effects of future conditions (i.e., climate change) on hazards
 - Current and future capabilities integrating hazard mitigation
 - One mitigation action per hazard



Local Mitigation Planning Policy Guide

FP 206-21-0002

Released April 19, 2022, Effective April 19, 2023 OMB Collection #1660-0062





- Critical facilities reorganized as Lifeline facilities
 - This includes airports, bridges, cell towers, correctional facilities, dams, schools/daycares, EMS, fire, hazmat, hospitals/health care, police, utilities, tornado sirens, wastewater
 - Inventory has been updated



















Hazards of Concern –

- Incorporated new hazards, and concise hazard profiles, including recent events
- Risk assessments for each hazard
- Climate change impacts incorporated into the probability of future occurrences
- Adaptive capacity to reduce vulnerability used in hazard ranking
- Impacts on population (general and socially vulnerable), buildings, lifelines, and economy





Jurisdictional Annexes

- Enhanced capability assessment including how hazard mitigation is integrated
- One mitigation action for every hazard of concern



2024 HMP Framework



Volume I

- Section 1. Introduction
- Section 2. Planning Process
- Section 3. County Profile
- Section 4. Risk Assessment
- Section 5. Capability Assessment
- Section 6. Mitigation Strategy
- Section 7. Plan Maintenance

Volume II

- Section 8. Planning Partnership
- Section 9. Jurisdictional Annexes

Appendices

- Appendix A. Adoptions
- Appendix B. Participation
- Appendix C. Meeting Documentation
- Appendix D. Outreach
- Appendix E. Mitigation Strategies
- Appendix F. Plan Maintenance
- Appendix G. Critical Facilities
- Appendix H. Linkage Processes

Volume I 1. Introduction

- Plan Purpose
- Background of the plan
- Plan Organization
- Planning Differences 2019 HMP vs. 2024 HMP

Phase

Phase 1: Organize Resources

The planning partnership is developed; resources are identified and obtained; public involvement is initiated. Technical, regulatory, and planning experts are identified to support the planning process.

Phase 2

Phase 2: Assess Risks

The planning partnership, with appropriate input, identifies potential hazards, collects data, and evaluates the characteristics and potential consequences of natural and man-made hazards on a community.

Phase 3: Develop a Mitigation Plan

The planning partnership uses the risk assessment process and stakeholder input to understand the risks posed by all hazards, determine what its mitigation priorities should be, and identify options to avoid or minimize undesired effects. The results are a hazard mitigation plan update, including updated mitigation strategies and a plan for implementation.

Phase 4: Implement the Plan and Monitor Progress

The planning partnership brings the plan to life in a variety of ways including implementing specific mitigation projects; changing the day-to-day operation of the Planning Area, as necessary, to support mitigation goals; monitoring mitigation action progress; and updating the plan over time.

HAZUS-MH was applied to help the Planning Area:

- · Identify Hazards (Phase 2)
- · Profile Hazards (Phase 2)
- · Perform a Vulnerability Assessment (Phase 2) includina:
- o Inventory Assets
- o Estimate Losses
- Evaluate Development Trends
- o Present Results of Risk Assessment

These results provide an input to Phase 3.

Volume I 2. Planning Process

MGTON COLLEGE

- Introduction
- Organization of the Planning Process
 - Organization of the Planning Partnership
 - Planning Activities
- Stakeholder Outreach and Involvement
 - Federal, State, and County Agencies
 - Regional and Local Stakeholders
 - Stakeholder and Neighbor Survey Summaries
- Public Participation Public Involvement
 - Public Survey Summary
- Plan Integration
- Integration with Planning Mechanisms and Programs
- Continued Public Involvement

Date	DMA 2000 Requirement	Description of Activity	Participants
June 20, 2023	2	Pre-Kick Off Meeting with Burlington County: Plan timing and administration, data needs and sharing, hazards of concern, dates, and next steps	Burlington County, Tetra Tech
August 22, 2023	2	Steering Committee Meeting #1: The purpose of the meeting was to introduce the Steering Committee members and contract consultant, provide an overview of the hazard mitigation planning process, identify the 2024 hazards of concern, discuss potential changes to the plan's goals and objectives, and to begin the information gathering processes.	Burlington County Division of Emergency Management, Burlington County Administration, Burlington County Department of Health, Burlington County Department of Public Information, Burlington County Department of Public Works, Burlington County Department of Resource Conservation, Burlington County Division of GIS, Burlington County Division of Solid Waste, Burlingtor County Department of Information Technology, Eastampton (Twp), Mansfield (Twp), Maple Shade (Twp), Moorestown (Twp), Springfield (Twp), American Water, Bordentown Regional School District, Burlington City Public Schools, Burlington Township School District, Holy Cross Preparatory Academy, Northern Burlington County Regular School District, Rowan College Burlington County Public Safety, NJOEM, Tetra Tech
August 29, 2023	2, 3c, 4a	Planning Partnership Meeting #1: The purpose of the meeting was to introduce the Planning	Burlington County Division of Emergency Management, Burlington County Administration

Volume I 3. County Profile

ALINGTON COLLEGE

- General Information
- Major Past Hazard Events
- Physical Setting
 - Location
 - Hydrography and Hydrology
 - Topography and Geography
 - Climate
 - Land Use and Land Cover
- Population and Demographics
 - General Population Characteristics
 - Vulnerable Populations
 - Population Trends

- General Building Stock
 - Development Trends and New Development
- Lifeline Facilities
 - Formerly discussed as Critical Facilities

Volume I 4. Risk Assessment



- 4.1 Hazard of Concern Identification
 - Process to review all potential hazards and identify the hazards that have the potential to impact the Planning Area
- 4.2 Methodology
 - Describes the various procedures and tools used to complete the risk assessment
 - Steps to do so included identifying and profiling each hazard of concern; determine exposure to each hazard; and assess the vulnerability of exposed population/buildings/economy

Volume I

JERSE!

4. Risk Assessment

- 4.3 Hazard Profiles
 - Created individual sections for each hazard of concern.
 - Each section includes:
 - —Hazard Profile description, location, extent, worst-case scenario, previous occurrences, climate change projections, and probability of future events
 - —Vulnerability Assessment impact on life/health/safety, impact on building stock and critical facilities, impact on economy, impact on the environment, future changes that may impact vulnerability, and changes in vulnerability since the last plan
- 4.4 Hazard Ranking
 - Provides a preliminary ranking (high, medium, low) of each hazard to show the Planning Area's hazards of greatest risk



Volume I 5. Capability Assessment

- What is currently available at the federal, state, and county level to support mitigation in Burlington County
 - Available plans, programs, & resources
 - Administrative and technical capabilities
 - Fiscal capabilities
 - Education and outreach







Financial

Technical



Education and Outreach

1

Volume I 6. Mitigation Strategy



- Past accomplishments
- Goals and Objectives
- Mitigation strategy development and update
 - Action identification
 - Evaluation and prioritization
 - Benefit/cost review

	2024 HMP Update Goals
1	Protect Life
2	Protect Property
3	Increase public preparedness and awareness
4	Develop and maintain an understanding of increased risk from hazards climate change impacts to natural hazards
5	Enhance mitigation capabilities to reduce hazard vulnerabilities
6	Support continuity of operations pre-, during, and post-hazard events
7	Reduce the risk of natural hazards for socially vulnerable populations



Volume I 7. Plan Maintenance



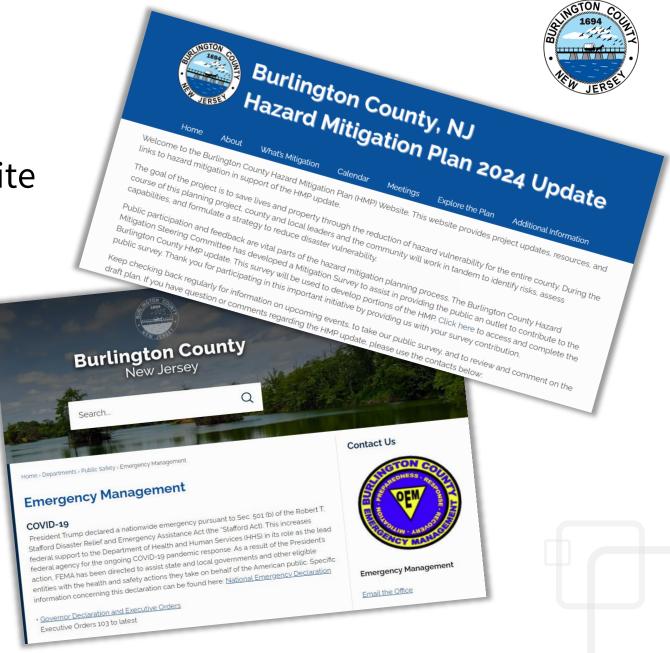
- Ongoing Planning Partnership meet annually to discuss HMP
- Monitoring
- Continuous evaluation and progress reports
- Updating
- Integrating the HMP with existing and future programs
- Continued public involvement



Volume I 7. Plan Maintenance

 Share updates on County website or HMP site?

 Who will be responsible for receiving, tracking, and filing public comments?



Volume II



Section 8 – Planning Partnership

- Participating jurisdictions
- Introduction to jurisdictional annexes

Section 9 – Jurisdictional Annexes

- Points of Contact and Who **Participated**
- Jurisdictional Profile
- Capabilities
- Risk Assessment
- Status of Past Mitigation Actions
- Current Mitigation Actions



annexes developed as a result of their plan update efforts.

8.1 PLAN MAINTENANCE PROCEDURES The Federal Emergency Management Agency (FEMA) mitigation. All participating jurisdictions must meet the requirements of Chapter 44 of the Code of Federal

OMA) for as many eligible

Hazard Mitigation Plan 2024 Update Burlington County, New Jersey

SECTION 9. JURISDICTIONAL ANNEXES

9.1 COUNTY OF BURLINGTON

This section presents the jurisdictional annex for the County of Burlington that provides resources and information to assist public and private sectors to reduce losses from future hazard events. This annex is not guidance of what to do when a disaster occurs. Rather, this annex concentrates on actions to reduce or eliminate damage to property and people that can be implemented prior to a disaster. Information presented includes a general overview of the municipality, who in the County of Burlington participated in the planning process, an assessment of the County of Burlington's risk and vulnerability, the different capabilities used in the County of Burlington, and an action plan that will be implemented to achieve a

9.1.1 Hazard Mitigation Planning Team

The County of Burlington identified the hazard mitigation plan primary and alternate points of contact and developed this plan over the course of several months with input from many County of Burlington departments, including Emergency Management, Department of Health, Information and Technology, Fire Marshal, and Transportation. The Deputy Emergency Management Coordinator represented the community on the Burlington County Hazard Mitigation Planning Partnership and supported the local planning process requirements by securing input from persons with specific knowledge to enhance the plan. All departments were asked to contribute to the annex development through reviewing and contributing to the capability assessment, reporting on the status of previously identified actions, and

Section Contents - Appendices



- Appendix A Plan Adoption
- Appendix B Participation Documentation
- Appendix C Meeting Documentation
- Appendix D Public and Stakeholder Outreach Documentation
- Appendix E Mitigation Strategy Supplementary Data
- Appendix F Plan Maintenance Tools
- Appendix G Critical Facilities
- Appendix H Linkage Procedures



FEMA Approval Process



- The plan is made available for public review.
- The second draft will be submitted to NJOEM and FEMA for review and approval.
- The third draft will be submitted to FEMA for review and approval
 - Once approved, FEMA will grant the plan 'Approvable Pending Adoption' status, meaning FEMA will approve the plan once it has been locally adopted.
- The County and municipalities will formally adopt the plan.
 - Resolution is submitted to FEMA and FEMA grants final approval.



Review the Draft Plan



- The entire plan will be posted on the Burlington County HMP website for a 30-day review period (starting February 20, 2024)
 - You can review sections of the plan during the public review, and we will incorporate any applicable revisions into the final deliverable to the State and FEMA
- NJOEM will begin their review after the public review period
- Public feedback to be incorporated as appropriate prior to submittal to NJOEM/FEMA for their review
 - If needed, we will hold a brief meeting to discuss public comments and how to incorporate – date TBD

Next Steps



- Draft Plan Review Meeting TODAY!
- Any edits to sections of the plan are due <u>March 21</u>
- Public Review Period (30 days) February 20
- Submit Draft Plan for NJOEM Review by mid April
- Submit Draft Plan for FEMA Review by mid May; begin adoption
- FEMA approves plan (early summer); continue adoption



In-Kind Tracking




Jurisdiction:		
Name:	Title:	

Date	Start Time	End Time	# hours	Task Description	Hourly Rate	Total # hours x rate	Comments describe task in more detail
					\$		

Scan the UR code for the online form to enter your time.



https://www.surveymonkey.com/r/BurlingtonInKindTracker



Questions?

